Unit 4: Artist as Explorer

Announcements:

- •Unit 4 activities + terms
- •Questions about midterm or assignment folders

Unit #4 Artist as Explorer

- Age of Exploration
- •Exploration in the New World

Art session 2b

•time to continue working on shell drawings



Unit 4 Activities

1. Lecture notes:

The Age of Exploration

List and explain three motivations that countries had for exploring other continents. Why were artists brought along on these expeditions?

North America during 1800's

What was North America like during this time, Geographically, politically etc. What was the main industry? Who lived west of the Mississippi River? What was the US gov't. attitude towards wilderness?

The Expedition

Where did the expedition go? What were their motivations for going? What was Bodmer's job on the expedition and why did Maximillian hire him? What type of artist was Bodmer before the trip?

The Legacy

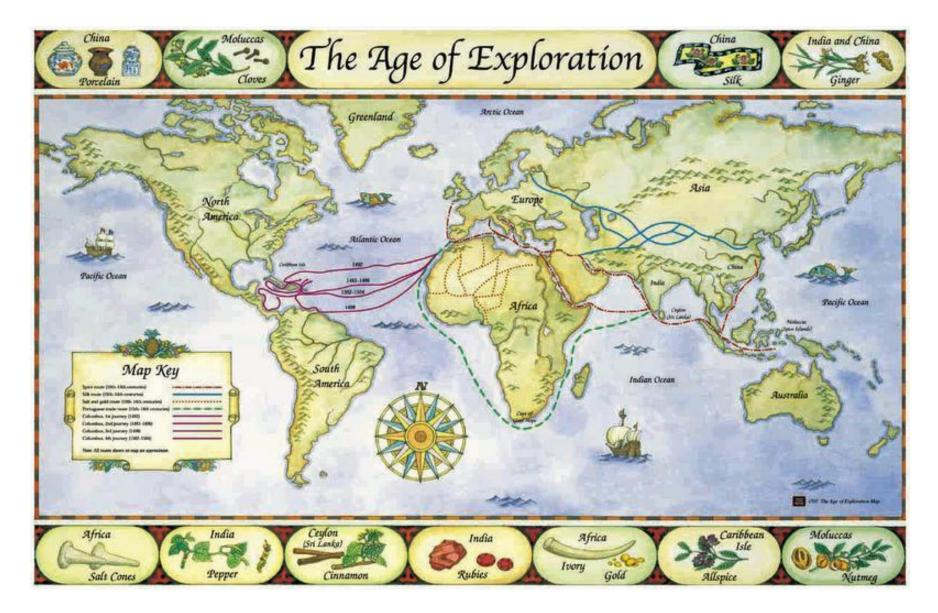
Why was Bodmer's illustrations so important to the Native populations? What happened to their culture soon after the expedition?

2. Video Write up: *View of a Vanishing Frontier*

UNIT 4 Terms

U.S. Fur Trade Mandan Keystone species Manifest Destiny Transcontinental Railroad Louisiana Purchase

Unit 4: Artist as Explorer



- The discoveries and inventions prevalent at the time
- Cartography
- Astrolabe
- Compass
- Larger, faster ships
- Cannons & firearms







For Gold, God and Glory

Tales of the sea monsters were based on real life sightings, along with mythological creatures, superstition and the fear of the unknown.

Artists of this time, documented these sightings from descriptions by sailors or desiccated specimens brought back.

Realism and accuracy were lacking






by: http://www.strangescience.net / published in: Historie Naturalle Générale et Particulièr reques ears in: Sketches of Creation by Alexander Winchell sters of the Sea by Richard Ellis

There be monsters...










Provided by: http://www.strangescience.net Originally published in: De Piscium & Aquatilium Animantum Natura Now appears in: Curious Woodcuts of Fancthir and Real Beasts by Conrad Gesner and The Book of Fabulous Beasts by Joseph Nigg



Provided by: http://www.strangescience.net Originally published in: Icones Animalium Now appears in: Monsters of the Sea by Richard Ellis

Age of Exploration

Discovery and later colonization of these distant continents warranted documentation of cultures, animals, plants and other valuable resources

Artists started to accompany the expeditions as early as 1500's



These artists include :

Jacques Le Moyne,


Florida---1564

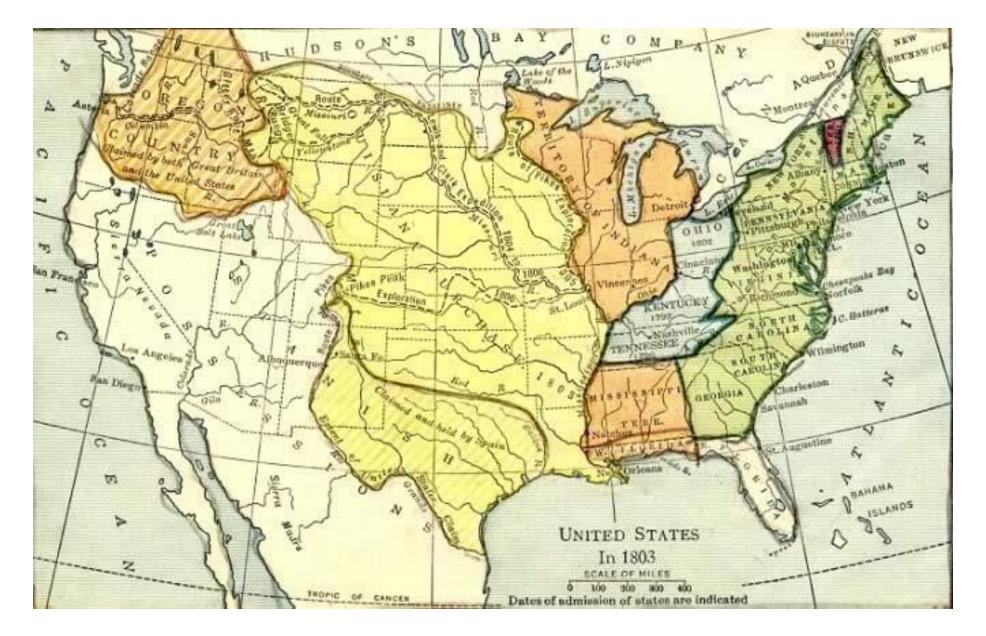
John White,

Roanoke Island, North Carolina-- 1585

Conrad Martins,

South America---1833-35 voyage of the Beagle





Exploration of North America



The mountain man


lived in wilderness of the west between 1810 – 1880.

many times men of mixed race, rejected by "civilized society"

they were trappers and explorers.

Along with the Native Americans, they were one of the few humans that lived in this untamed part of the continent.

Fur trade 1670's to its end in 1840's



fur trade created a need for...

- Main river systems
 - Mississippi, Missouri and Ohio
- trading posts as places for exchange
- steamboats for transportation downstream.
- forts for safe passage and wintering settlements





KARL BODMER & PRINCE MAXIMILIAN: Artist as Explorer





Prince Maximilian 1782-1867

Born in Prussia

classically trained naturalist, ethnographer and explorer




Karl Bodmer- 1809 – 1893


born in Switzerland

Classically trained landscape painter

Portrait of Bodmer by Millet, 1850

Karl Bodmer





Karl Bodmer (1809-1893) David Dreidoppel




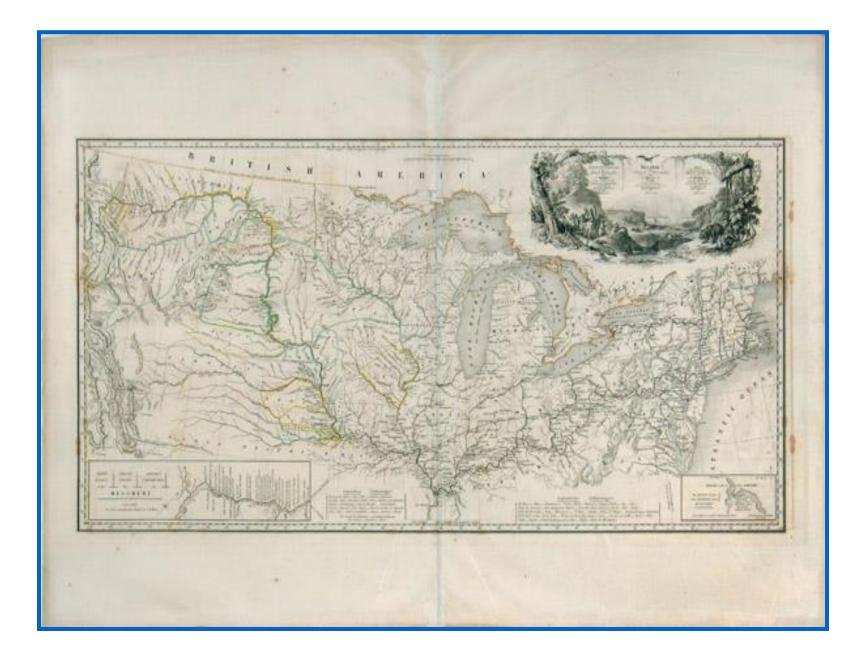
Expedition of high scientific importance
From 1832-1834
Karl Bodmer and Prince Maximilian
Record cultures and natural history






•Watershed drains 530,000 sq. miles of the eastern Rocky **Mountains** •The 4th longest river in the world •Spans parts of 9 states •Carried 350 million tons of sediment per year now only 20 to 25 million tons









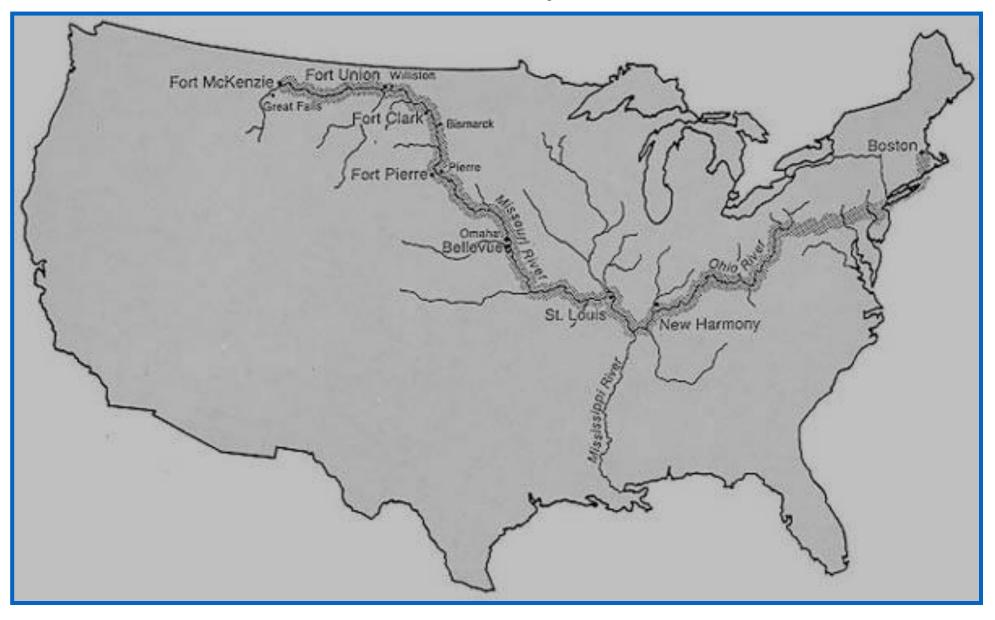


1804-06 Lewis and Clark expedition Lewis –

captain in the army amateur naturalist Clark cartographer.







Artist as Explorer: background

Native Tribes: Mandan Sioux Hidatsa Osage Missouri





Art assignment #2

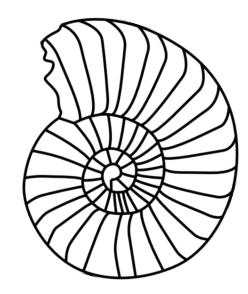
Preliminary drawing

- Draw a simple contour line drawing of the snail shell handed out in class, in graphite, showing suggestions of texture and markings.
- Practice using the accuracy techniques introduced in class.

Draw Lightly !!!

Adding shading and value

- On a separate piece of paper, practice your shading stroke and draw a shaded sphere – elements of shading
- Complete your simple line drawing by using the shading techniques discussed in class.





Shading tips

- Use a strong light source to make shadows stand out.
- Create a shading map using light pencil strokes to plan where your main shadows will be.
- Slowly build up the tone in the darkest areas
- Avoid using dark lines
- Reserve the white of the paper for highlights
- Have the stripes and interior lines follow the form of the subject.
- If you do include a cast shadow don't let it distract away from the main drawing

